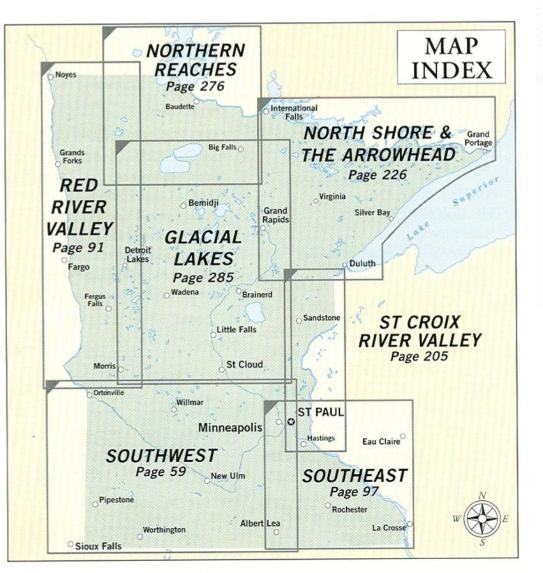
ARROWHEAD REGION OVERVIEW HEADING TO DULUTH VIDEO FISHING ISSUES H-O-L (0-16)

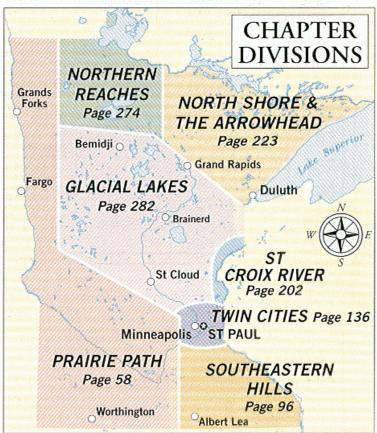
DRIVE AROUND DULUTH UP THE NORTH SHORE FORESTRY

MINING ISSUES H-O-L (16-36)
IRON RANGE – LAKE AIR PHOTOS
TOWER MINE VIDEO CLIP

ACTIVITY

NORTH SHORE ARROWHEAD







FACTS ABOUT MINNESOTA

Land of 10,000 Lakes

STATE NAME: Derived from two Dakota Indian

words meaning "Clear Water"

NICKNAME: Gopher State, North Star State

CAPITAL: St. Paul

ENTERED UNION: May 11, 1858

STATE BIRD: Common loon

STATE FLOWER: Showy lady's-slipper

STATE TREE: Red pine STATE FISH: Walleye

GEOGRAPHY:

Size: 84,402 sq miles, 12th largest Highest point: 2,301' Eagle Mountain

Lowest point:

602' Lake Superior



Common loon

FIVE LARGEST CITIES:

Minneapolis: 368,383 St. Paul: 272,235 Bloomington: 86,335 Duluth: 85,493

Rochester: 70,745

CLIMATE:



Hottest Day 114° F Moorhead July 6, 1936



-60° F at Tower Feb. 2, 1996



Mean annual rainfall 19" northwest 32" southeast

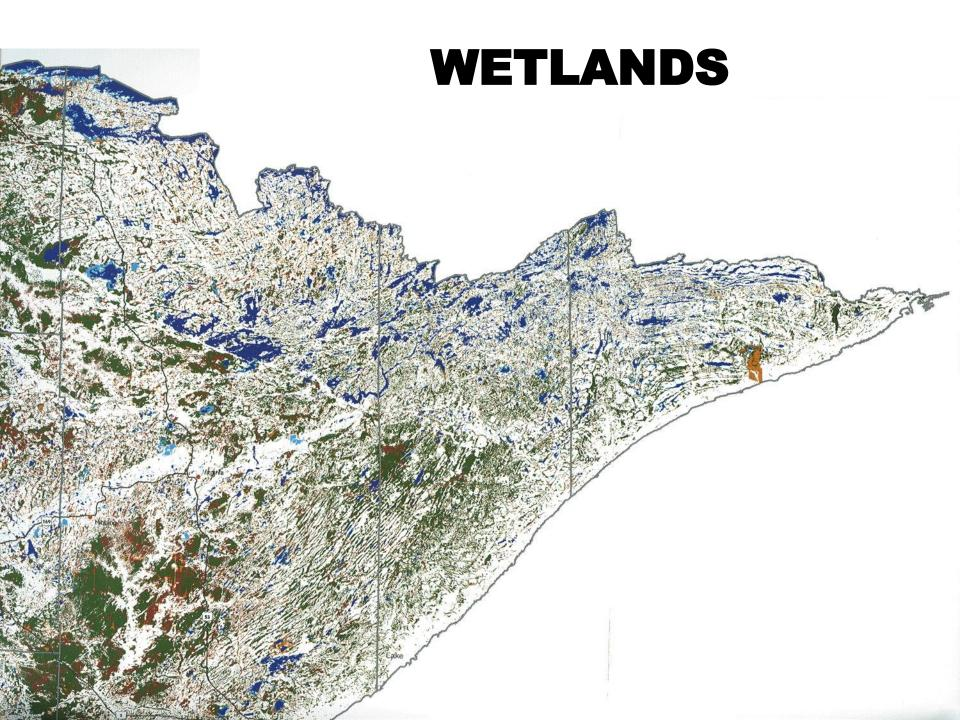


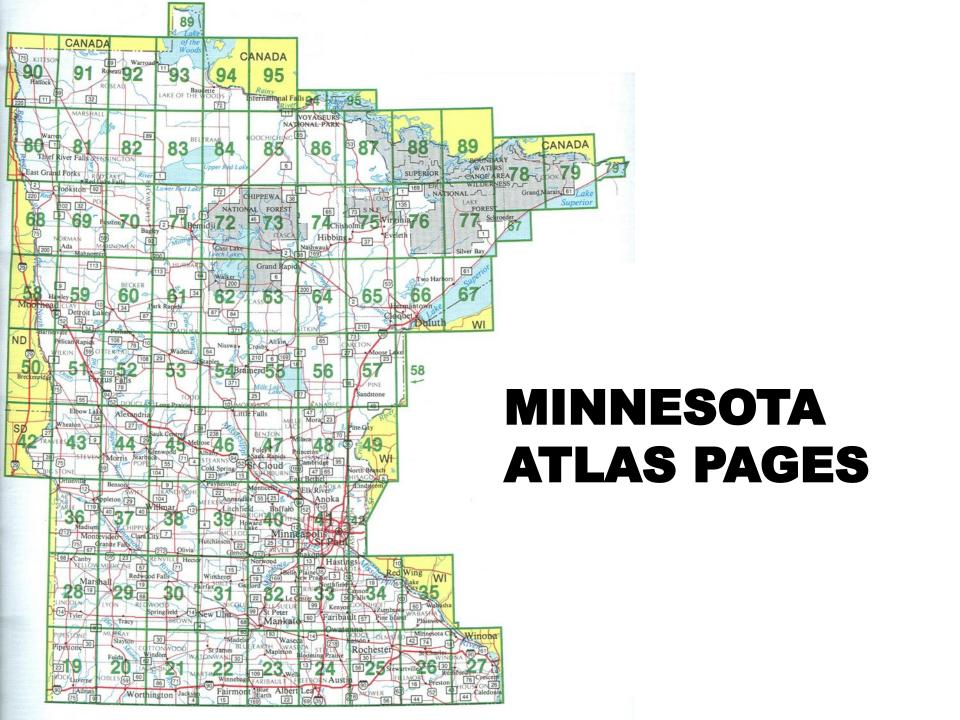
Mean annual snowfall 70" northeast 34" southwest

FAMOUS MINNESOTANS:

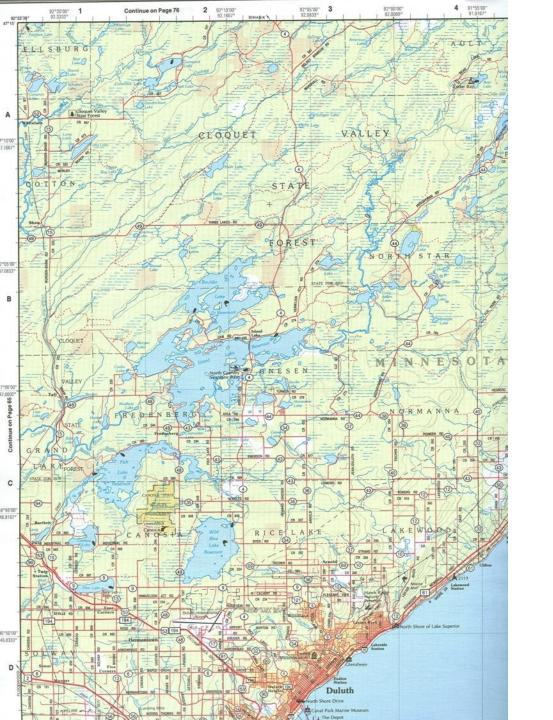
The Andrews Sisters, Warren Burger, Harry Blackmun, William O. Douglas, Bob Dylan, F. Scott Fitzgerald, Judy Garland, Jean Paul Getty, Hubert H. Humphrey, James "the Body" Ventury, Garrison Keillor, Prince, Jessica Lange, Sinclair Lewis, Charles A. Lindbergh, Jr., Walter Mondale, Jane Russell, Harrison Salisbury, Charles Schulz, Roy Wilkins












































Sight Blight

















Lake Superior Fisheries H-O-L #4 (0-16)



ARRIVING AT DULUTH










Panoramic view










International Port



























Downtown Duluth














Graffiti Graveyard


















DULUTH HARBOR































Duluth Weather



ALONG THE NORTH SHORE









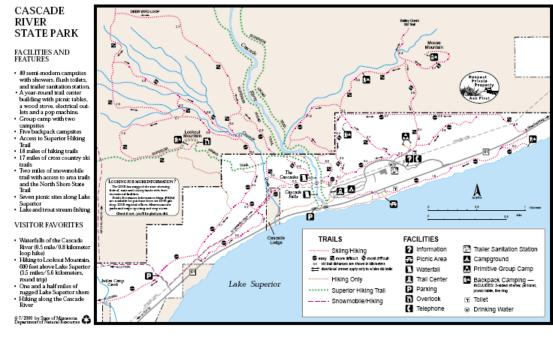




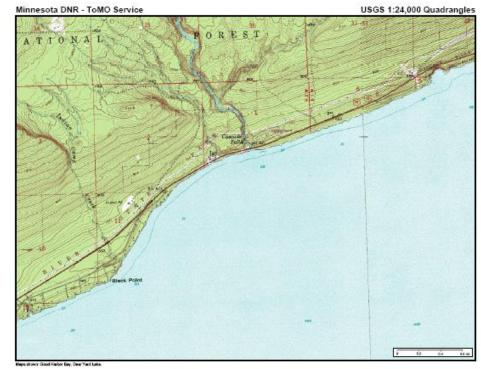




State Park – Trail Information MN DNR









Duluth to Two Harbors

























AT THE CABIN















ALONG THE SHORE
























































IN THE WOODS



GOOSEBERRY FALLS HIKING TRAILS














GOOSEBERRY FALLS HIKING TRAILS




















Waterfalls Wetlands



UP NORTH IN THE WINTER
















































ST LOUIS RIVER





RIVER CLASSIFICATION I II III III











Reinventing Forestry












66 E1








67 B7











9-24-99 C00-45-3

H-O-L #4 Taconite (16-36)

MINES














Hibbing Area






Aqua-culture Taconite






74 E1




75 C7



74

75


75 IRON MOUNTAIN









67 6B



66 5C

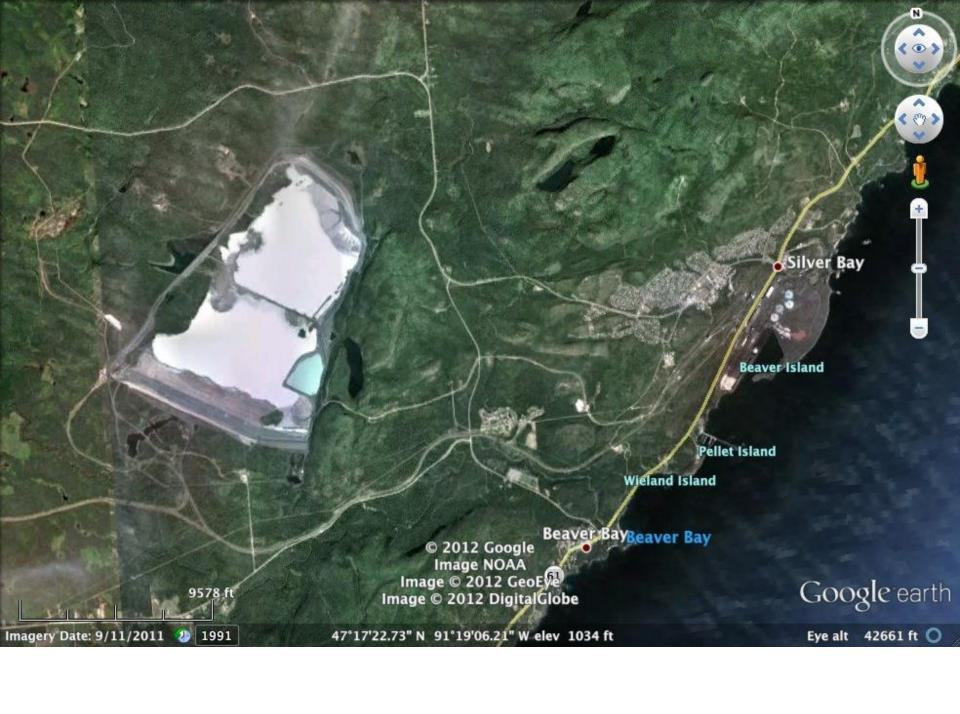


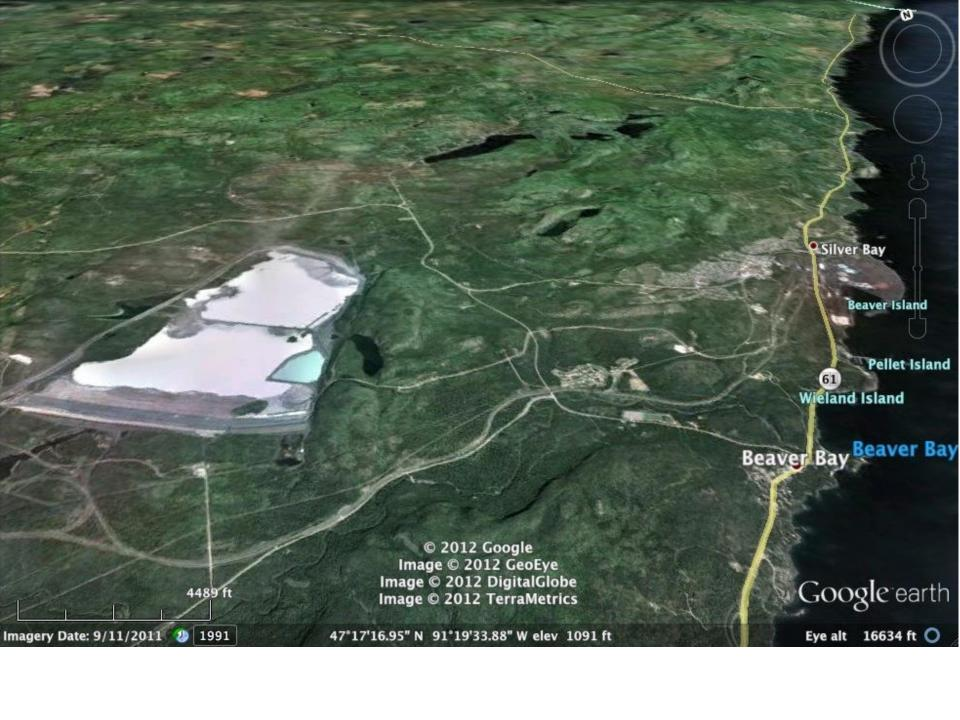
























78 B4

